SOCIAL STUDIES GRADE FOUR HOMEWORK ASSIGNMENTS 2020

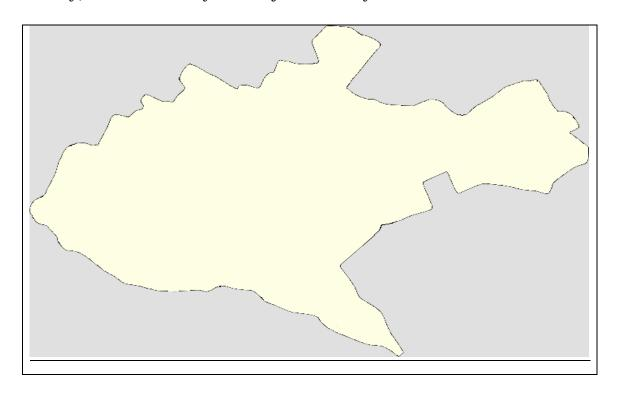
NATURAL AND BUILT ENVIRONMENT

1. NATURAL ENVIRONMENT WEEK 1

Activity 1: Draw and label the four main points of a compass.	Activity 2; Draw and label the eight points of a compass.	
a) The point of the compass betwe	en South and West is called	
b) The point of the compass between	en North and West is called	
c) The point of the compass betwe	en East and South is called	
d) The point of the compass between	een East and North is called	

WEEK 1

Activity 3; The map below shows the Nairobi City County. Label Machakos County, Kiambu County and Kajiado County.



WEEK 2

Activity 1; Study the picture below and name any four physical features you can see.



i.	
ii.	
ii.	
iv.	

Activity 2; Study the map of Korona area below and answer the questions below.



- What is the name given to the four main points of a compass? i.
- ii. Using the compass on the map of Korona area, state the direction of:
 - a) Rehema area is to the _ _____ of Korona area.
 - b) _____ is to the West of Molio area

 - c) _____ is to the North of Korona area.
 d) ____ is to the South West of Korona area.

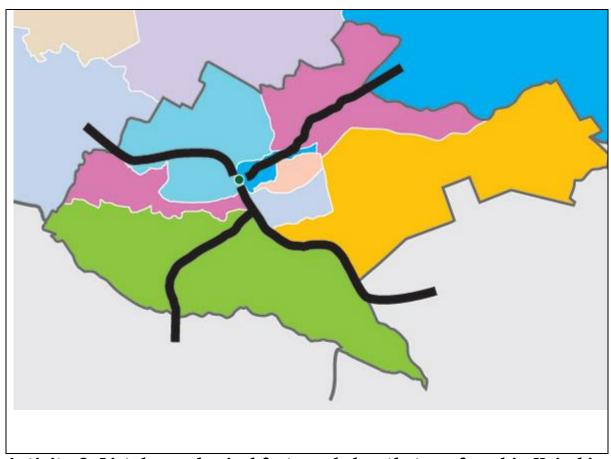
Activity 3; Our Country Kenya is divided into 47 Counties.

Study the map below and colour our county green, Kiambu county red, Machakos County yellow and Kajiado county brown.



WEEK 3

Activity 1; Using the map below, Identify all the sub counties in Nairobi city county.



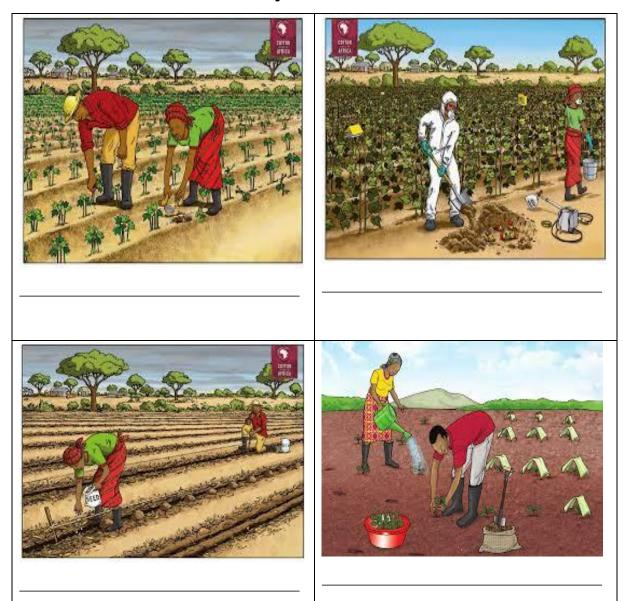
Activity 2; List down physical features below that are found in Nairobi City County only.

	1.	
	ii.	
	iii.	
b)	Hills	
	i.	
	ii.	
	iii.	
c)	Rivers	
	i.	
	ii.	
	iii.	

a) Valleys

d) Plains	3
i.	
ii.	
iii.	
Activity	3; List down any five importance of physical features in our
•	5, List down any live importance of physical leadures in our
county.	
i.	
ii.	
iii.	, <u> </u>
iv.	, <u> </u>
v.	
WE	CEK 4
-	y 1; Using your own creativity make a poster that can be used
to encou	rage people in your neighbourhood to conserve our
environn	nent. (20marks)
Activity	2; Study the weather wheel below and use it to answer the
•	s that follow
question	s that lonow
1.	a long period of time over which one type of weather is experienced
	is called a
2	The two main seasons experienced in our county are
	and seasons.
	List down the rainy months in our county.
I.	
II.	
III.	
IV.	
V.	·
VI.	,

Activity 3; Study the pictures below and write the season when the activities are done in our county.



WEEK 5

Activity 1; Discuss with your parents the four effects of each of the following seasons.

a)	Wet s	eason
	v.	
	vi.	
	vii.	
	viii.	
b)	Dry s	eason
	i.	
	ii.	
	iii.	
	iv.	

BUILT ENVIRONMENT

Historic environments in our county

i.		
ii.		
iii.		
iv.		
v.		
vi.		
ctivity	3; List down any for	ur of the following historical built
	nents in our county.	
	_	
) Museu:	ms	
i.		
ii.		
iii.		
iv.		
	oric monuments	
i.		
ii.		
iii.		
iv.		
	ural centre	
i.		
ii.		
iii.		
iv.		

Activity 2; List down any six historical buildings you have ever visited.

Activity 4; Identify by naming the following historical and built environment in our county.

